
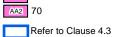


Burwood Local Environmental Plan 2012

Height of Buildings Map

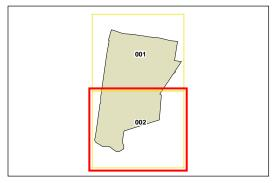
- Sheet HOB_002

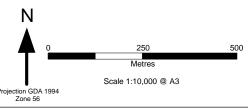




Cadastre

Cadastre 31/05/2012 © Burwood Council





Map Identification Number: 1300_COM_HOB_002_010_20120606

